**Southern Gateway** 

Rob Percival Area Planning Manager – Nottingham City Council

14<sup>th</sup> February 2018





Southern Gateway

Sneinton Market

Island Site

Waterside



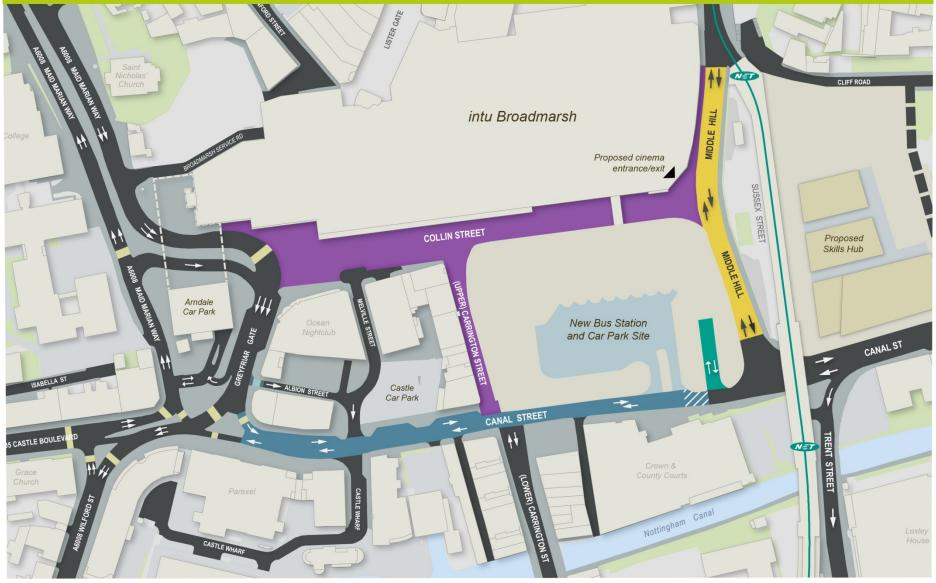


## Southern Gateway

Proposed Development Potential Development Opportunities Existing Pedestrian Links Proposed Pedestrian Links Pedestrianisation Junction Improvements Proposed Bus Route Southern Relief Route



# **Broadmarsh Roadspace Transformation**





© Crown copyright and database right 2017. Ordnance Survey Licence number 100019317.





**Carrington Street & Canal Street Junction Improvements** 






## Intu Broadmarsh Shopping Centre



#### Axonometric View 1





0622 Broadmarsh Car Park Curved Corner Option - 20th October 2017

leonard design architects





### **Broadmarsh Car Park & Bus Station**

#### Collin Street - Carrington Street View (Curved Option)





0622 Broadmarsh Car Park Curved Corner Option - 20" October 2017

leonard design architects



Nottingham City Council

#### **Broadmarsh Car Park & Bus Station**





**Nottingham Skills Hub** 







**Nottingham Skills Hub** 





**Station Street** 





**Unity Square** 




**Former Hicking Pentecost, Crocus Street – Phase 2** 





**Former Hicking Pentecost, Crocus Street – Phase 2** 





**Queens Road – Summer Leys** 





**Crocus Street - Cresswell Site** 





**Crocus Street - Cresswell Site** 





The Vantage - Waterway Street West





## London Road – Former PFS Site







**Meadow Lane**